PT Merdeka Copper Gold Tbk The Convergence Indonesia 20th Floor Jl. H.R. Rasuna Said, Karet Kuningan, Setiabudi Jakarta 12940 - Indonesia



14 June 2021

Latest drilling from Tujuh Bukit Copper Project

PT Merdeka Copper Gold Tbk (IDX: MDKA, "Merdeka", "Company") is pleased to provide this update covering the most recent drilling from the Tujuh Bukit Copper Project ("TB Copper", "the Project") (MDKA 100%) located on the eastern end of the island of Java, Indonesia. All eleven recent drill holes returned significant intercepts of copper and gold mineralisation. Including some of the thickest high grade intersections ever recorded at Tujuh Bukit.

The focus of the current drilling program is extending the Eastern part of the Upper High Grade Zone ("UHGZ") toward the North, and infill drilling of the Southern and Western areas of the UHGZ where spacing between holes is greater than 300 metres. All these areas are easily accessed by drilling from the centrally located exploration decline.

- The most recent eleven holes of the current infill drilling program have returned intercepts in line with, or exceeding expectations.
- Selected results from the latest drilling include¹:
 - 636.1 metres @ 0.8% Cu and 1.0 grams / tonne Au from 0 metres in UHGZ-21-046, (including 406 metres @ 1.0% Cu and 1.4 grams / tonne Au from 10 metres)
 - 516 metres @ 0.9% Cu and 0.9 grams/tonne Au from 14 metres in UHGZ-21-045, (including 418 metres @ 1.1% Cu and 1.0 grams / tonne Au from 74 metres)
 - 316.7 metres @ 0.7% Cu and 1.0 grams/tonne Au from 292 metres in UHGZ-21-047, (including 138 metres @ 0.9% Cu and 1.4 grams / tonne Au from 442 metres)
 - 269.8 metres @ 1.2% Cu and 0.8 grams/tonne Au from 364 metres in UHGZ-21-043, (including 116 metres @ 1.8% Cu and 1.2 grams / tonne Au from 484 metres)
 - 163.5 metres @ 0.8% Cu and 1.2 grams/tonne Au from 286 metres in UHGZ-21-042, (including 128 metres @ 0.9% Cu and 1.3 grams/tonne Au from 288 metres)
 - 176 metres @ 0.8% Cu and 0.8 grams/tonne Au from 244 metres in UHGZ-21-044, (including 104 metres @ 1.1% Cu and 1.2 grams/tonne Au from 258 metres)

The full copper and gold intercepts discussed in this report are listed in Table 2.

Merdeka Vice President Director, Simon Milroy, commented:

"These latest results from the drilling programme includes some of the best intersections ever at Tujuh Bukit. Hole 46 returned a 636m long intersection over the full length of the hole from the collar to the end of the hole grading 0.8% Cu and 1 gram per tonne gold. This hole was still in mineralisation when it was stopped due to drilling difficulties. Follow up holes will be drilled to test the full extent of the mineralization in this area. These wide and high grade recent results continue to demonstrate that the Tujuh Bukit Copper Project is one of the world's best undeveloped copper gold deposits".

¹ Results reported using a 0.2% Cu cut-off, and a minimum intercept length of 30 metres.



UPPER HIGH GRADE ZONE

The UHGZ exploration target has been defined within the top 500 metres of the Tujuh Bukit Copper Project Mineral Resource and contains an Exploration Target ranging from 250-300 Mt @ 0.7-0.9 % Cu & 0.7-0.9 grams/tonne Au.

Infilling drilling of the sparsely drilled western and southern parts of the UHGZ has commenced with four out of the five rigs now targeting these areas. Drilling is focused on accelerating data collection for permitting, resource estimation, and subsequent mining and other studies in the UHGZ

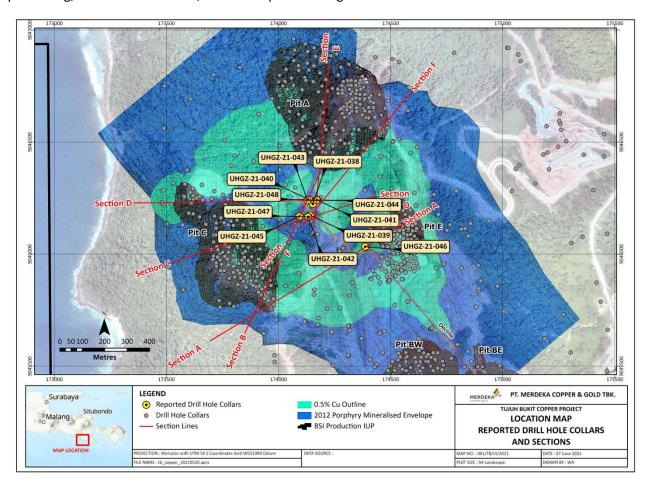


Figure 1: Location map of Tujuh Bukit Copper Project showing reported drill hole collars and sections, 2012

Mineralised outline, 0.5% copper contour and surface features.

DRILLING RESULTS

Drilling is conducted from a limited number of underground drilling locations, and regularly spaced sections are not achievable. Therefore, the reported drill holes have been grouped into six "drilling sections" (sections A to F) as shown in Figure 1. On each section, the location of the significant intercepts and the intercept table is shown.

Drilling Section A – Drill hole UHGZ-21-046

Drillhole UHGZ-21-046 was designed to delineate the western extension of the higher grade mineralisation encountered during the development of the Exploration Decline and test the western limits of the mineralised boundary.



Drill hole UHGZ-21-046 ended prematurely at a depth of 636.1 metres (planned total depth was 780 metres) due to drilling difficulties. The entire hole was mineralized, and returned 636.1 meters @ 0.8 % Cu and 1.0 grams / tonne Au, including 406 metres @ 1.0 % Cu and 1.4 grams / tonne Au from 10 metres. UHGZ-21-046 confirmed that the mineralisation encountered in the Exploration Decline continues into the western part of the UHGZ. Additional drilling is planned to test the western boundary of the porphyry mineralisation.

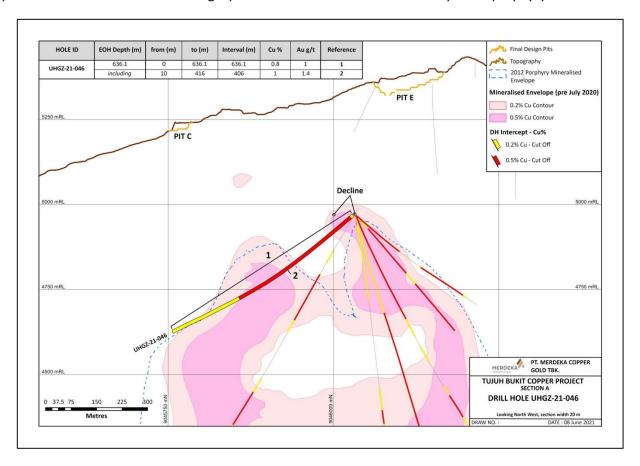


Figure 2: Drill section A, showing drill hole UHGZ-21-046 along with mineralised envelopes and drilling intercept information.

Drilling Section B - Drill holes UHGZ-21-038, UHGZ-21-040, UHGZ-21-041 and UHGZ-21-045

A total of four holes were drilled on section B with three holes drilled towards the north-east (UHGZ-21-038, UHGZ-21-041 and UHGZ-21-040), and one hole was drilled toward south-west (UHGZ-21-045).

The three north-easterly holes were planned to infill a significant gap in the previous drilling. All of the drill holes successfully confirmed the extension of higher grade mineralization and the north-eastern extension for the extension of the mineralization.

The north-east drilling returned the following mineralised intercepts:

- UHGZ-21-038 214 metres @ 0.5 % Cu and 0.6 g/t Au;
- UHGZ-21-040 114 metres @ 0.8% Cu and 1.2 g/t Au; and,
- UHGZ-21-041 128 metres @ 0.8% Cu and 1.2 g/t Au.

UHGZ-21-045 was designed to confirm the continuity and boundaries of the higher grade copper mineralisation in the sparsely drilled south-western area of the UHGZ. The drill hole failed to reach the



planned depth of 730m due to technical drilling difficulties and ended in mineralisation at 612m. The hole returned a result of 516 metres @ 0.9 % Cu and 0.9 g/t Au from 14 metres, including 418 metres @ 1.1 % Cu and 1.0g/t Au from 74 metres, and 42 metres @ 0.5 % Cu and 0.8 g/t Au from 570 to 612 metres (end of hole).

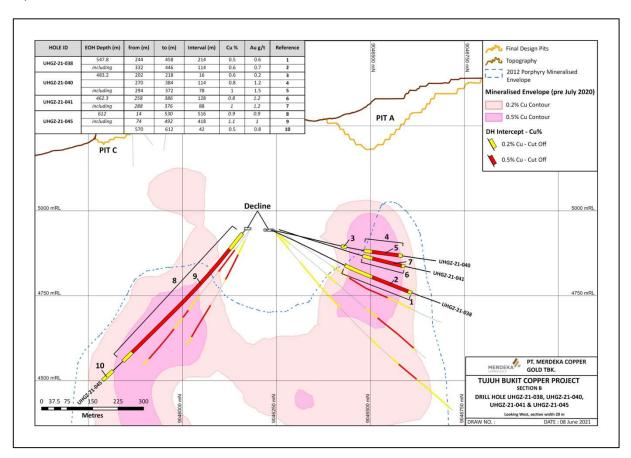


Figure 3: Drill section B, showing drill holes UHGZ-21-038, UHGZ-21-040, UHGZ-21-041 & UHGZ-21-045 along with mineralised envelopes and drilling intercept information.

Drilling Section C – Drill holes UHGZ-21-042 and UHGZ-21-047

Drill holes UHGZ-21-42 and UHGZ-21-47 were drilled to confirm the mineralisation intersected by widely spaced (greater thand 300 metres) historical holes in the western part of the UHGZ.

Hole UHGZ-21-042 returned intercepts of 150 metres @ 0.8% Cu and 0.7 g/t Au from 44 metres, and 163.5 metres @ 0.8% Cu and 1.2 g/t Au from 286 metres to the end of hole.

Hole UHGZ-21-047 returned intercepts of 108 metres @ 1.3% Cu and 1.5 g/t Au from 80 metres, and 316.7 metres @ 0.7% Cu and 1.0 g/t Au from 292 metres to the end of hole, including 138 metres @ 0.9% Cu and 1.4 g/t Au from 442 metres.

These results will be followed up with drilling from different orientations to confirm the western boundary of the mineralisation in this area. Both holes did not achieve the planned end of hole depths due to drilling difficulties, and, therefore the mineralisation remains open to the west.



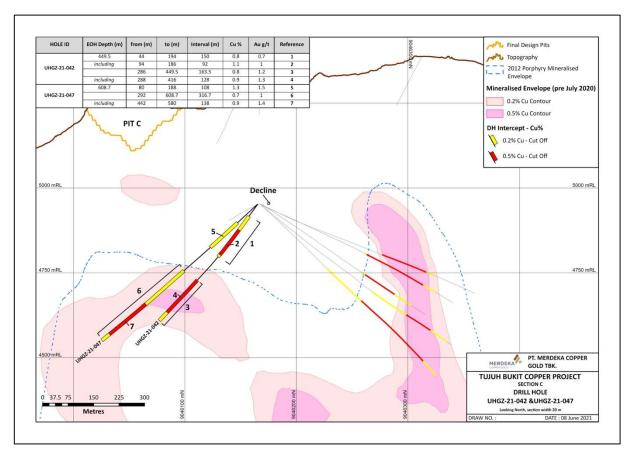


Figure 4: Drill section C, showing drill hole UHGZ-21-042 and UHGZ-21-047 along with mineralised envelopes and drilling intercept information.

Drilling Section D – Drill holes UHGZ-21-043

Drill hole UHGZ-21-043 was designed to confirm the higher grade copper mineralisation encountered in a recent (2020) hydrology surface drill hole (MBH-20-041) in the north-western area of the UHGZ.

The drill hole returned a significant intercept of 269.8 metres @ 1.2% Cu and 0.8 g/t Au from 364 metres to the end of hole, including 116 metres @ 1.8% Cu and 1.2 g/t Au from 484 metres. The results from this hole are particularly encouraging as this area has been historically under drilled, and further drilling is planned to follow up on these results. The hole did not achieved the targeted depth of 900 metres due to drilling failure, and, therefore the mineralisation remains open to the west.



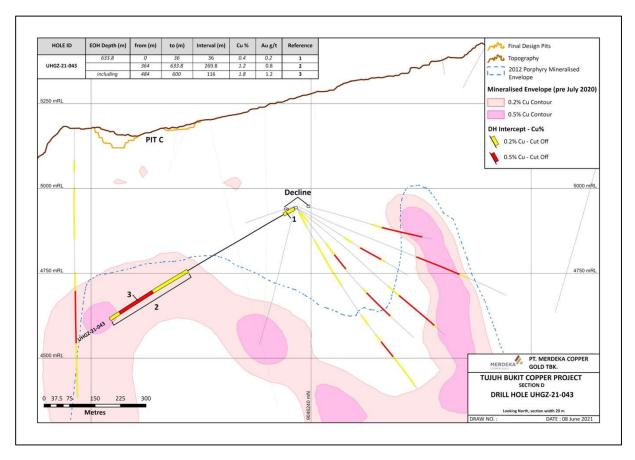


Figure 5: Drill section D, showing drill holes UHGZ-21-043 along with mineralised envelopes and drilling intercept information.

Drilling Section E – Drillhole UHGZ-21-044 and UHGZ-21-048

Drill holes UHGZ-21-044 and UHGZ-21-048 targeted the northern extents of the interpreted higher grade mineralisation of the eastern block, and drilled to depths of 565.2 metres and 579.5 metres, respectively. The holes are drilled on similar orientations and are spaced approximately 160 metres apart vertically. The mineralised intercepts include:

- UHGZ-21-044 recording 176 metres @ 0.8% Cu and 0.8 g/t Au from 244 metres, including 104 metres @ 1.2% Cu and 1.2 g/t Au from 258 metres
- UHGZ-21-048 returned 280 metres @ 0.6% Cu and 0.5 g/t Au from 198 metres, including 134 metres @ 0.9% Cu and 0.8 g/t Au from 262 metres.

These holes have extended the known mineralisation in the eastern part of deposit approximately 80-100 metres to the north. Further step out drilling along strike is planned following these successful holes.



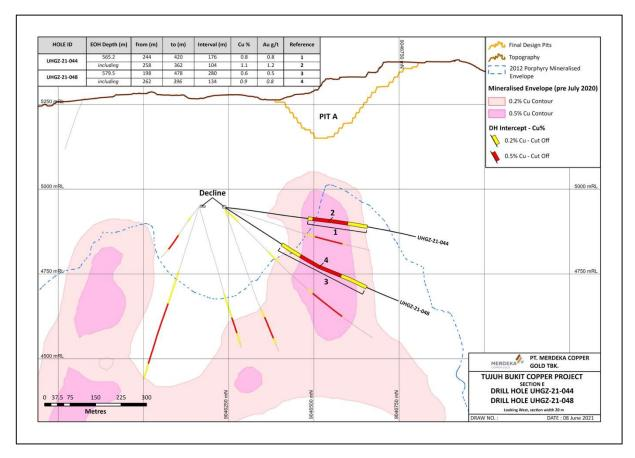


Figure 6: Drill section E, showing drill hole UHGZ-21-048 along with mineralised envelopes and drilling intercept information.

Drilling Section F – Drill hole UHGZ-21-039

Drill hole UHGZ-21-039 was designed to intersect a drilling gap in the interpreted higher grade mineralisation in the eastern area of the UHGZ, and was successfully drilled to the target depth of 655m. The results for this hole included a mineralised intercept of 198m @ 0.6% Cu and 0.5g/t Au from 402m, which has closed the gap in the mineralised envelope from previous drilling.



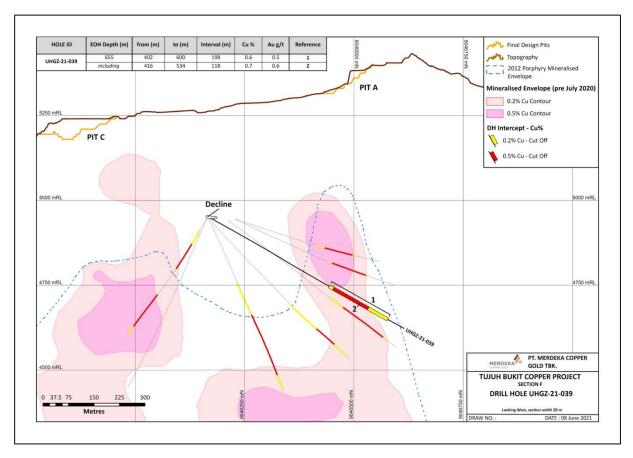


Figure 7: Drill section F, showing drill hole UHGZ-21-039 along with mineralised envelopes and drilling intercept information.

Ongoing Operations

Underground drilling operations are continuing at TB Copper, with a further 33,000m of underground drilling scheduled for 2021.

Five Sandvik DE150 drill rigs are currently operating from the northern end of the exploration decline, with a 6th rig currently being mobilised to site. These rigs are drilling a combination of PQ3, HQ3 and NQ3 sized core, which provides excellent samples for resource definition and sufficient material for various metallurgical and geotechnical test work. Surface drilling will commence in Q2 2021 to fast track the resource definition program for the Tujuh Bukit Copper Project on the periphery of the mineralisation where drilling from underground is less efficient.

ABOUT TUJUH BUKIT COPPER PROJECT

Location

The Project is located approximately 205 kilometres southeast of Surabaya, the capital of the province of East Java, Indonesia and 60 kilometres southwest of the regional centre of Banyuwangi.

Access to the Project area is via multiple daily flights to Banyuwangi. From Banyuwangi, it is about 60 kilometres to the Tujuh Bukit mine site via sealed public roads.



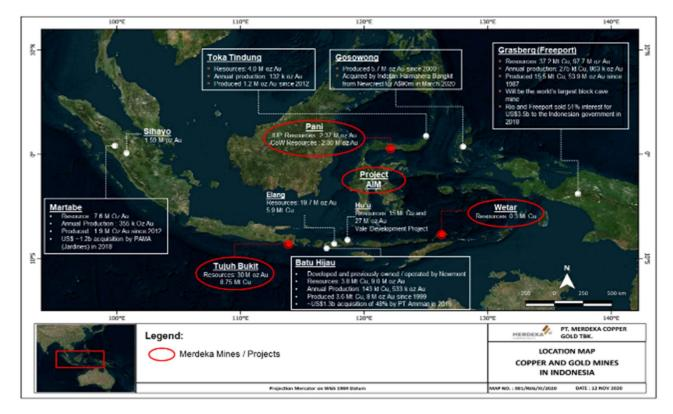


Figure 8: Tujuh Bukit location, along with other major mines in Indonesia.

Geology & Resources

The Tujuh Bukit high-sulphidation Au-Ag deposit and deeper Cu-Au-Mo mineralisation is part of the Tujuh Bukit district in Southeast Java.

The mineralisation is related to a deep-seated sequence of tonalite porphyry intrusions and associated stock-works, which have intruded a basal sequence of volcanoclastic sandstones, siltstones and andesitic flows. A precursor diorite is crosscut by the outer margins of a diatreme breccia complex. The diatreme event and porphyry mineralisation is overprinted by high sulphidation alteration and associated mineralisation.

The most recent Mineral Resource estimate was released in December 2014, with the results tabulated below:

Category	Ore (million tonnes)	Copper (%)	Gold (grams/to nne)	Copper (kilo tonnes)	Gold (million ounces)
Measured	-	-	-	-	-
Indicated	-	-	-	-	-
Inferred	1,900	0.45	0.45	8,753	28.3
Total	1,900	0.45	0.45	8,753	28.3

Table 1: Tujuh Bukit Copper Project Resource at 0.2% Cu cut-off 1

NOTES

1. https://www.merdekacoppergold.com/en/assets/resources-and-reserves/



Table 2: Significant new drilling intersections

Hole ID	Collar East	Collar North	Collar RL	Dip	Azimuth	End of Hole	From	То	Interval	Cu %	Au grams /
	WGS84 50S	WGS84 50S	+5,000m ASL		WGS84 50S	Depth (metres)	(metres)	(metres)	(metres)		tonne
UHGZ-21-038	174153	9046224	4944	-22.4	17.8	547.8	244	458	214	0.5	0.6
UHGZ-21-036	174155	9040224	4944	-22.4	17.0	including	332	446	114	0.6	0.7
UHGZ-21-039	174143	9046172	4947	-26.8	40.2	655	402	600	198	0.6	0.5
UHGZ-21-039	174145	9040172	4947	-20.6	40.2	including	416	534	118	0.7	0.6
						483.2	202	218	16	0.6	0.2
UHGZ-21-040	174136	9046244	4941	-11.1	21.3	including	270	384	114	0.8	1.2
						including	294	372	78	1.0	1.5
UHGZ-21-041	174172	9046241	4945	-18.4	24.1	462.3	258	386	128	0.8	1.2
UHGZ-21-041	1/41/2	9046241	4945	-18.4	24.1	including	288	376	88	1.0	1.2
						449.5	44	194	150	0.8	0.7
UHGZ-21-042	174133	9046166	4947	-53.9	253.4	including	94	186	92	1.1	1.0
UHGZ-21-042	1/4155	9040100	4947	-55.9	255.4		286	449.5 EOH	163.5	0.8	1.2
						including	288	416	128	0.9	1.3
						633.8	0	36	36	0.4	0.2
UHGZ-21-043	174129	9046240	4941	-27.7	269.2		364	633.8 EOH	269.8	1.2	0.8
						including	484	600	116	1.8	1.2
UHGZ-21-044	174171	9046242	4946	-5.1	5.0	565.2	244	420	176	0.8	0.8
UNGZ-21-044	1/41/1	9040242	4946	-5.1	5.0	including	258	362	104	1.1	1.2
						612	14	530	516	0.9	0.9
UHGZ-21-045	174093	9046168	4945	-50.8	204.8	including	74	492	418	1.1	1.0
							570	612 EOH	42	0.5	0.8
UHGZ-21-046	174386	9046033	4968	-38.2	238.2	636.1	0	636.1 EOH	636.1	0.8	1.0
						including	10	416	406	1.0	1.4



Hole ID	Collar East	Collar North	Collar RL	Dip	Azimuth	End of Hole	From	То	Interval	Cu %	Au grams /
	WGS84 50S	WGS84 50S	+5,000m ASL		WGS84 50S	Depth (metres)	(metres)	(metres)	(metres)		tonne
						608.7	80	188	108	1.3	1.5
						008.7	80	608.7	108	1.3	1.5
UHGZ-21-047	174132	9046166	4947	-41.4	253.5		292	EOH	316.7	0.7	1.0
						including	442	580	138	0.9	1.4
111167 21 049	174171	9046241	4945	21.2	F 0	579.5	198	478	280	0.6	0.5
UHGZ-21-048	1/41/1	9040241	4945	-31.2	5.0	including	262	396	134	0.9	0.8

- (1) Reported at a 0.2 % Cu cutoff
- (2) Minimum composite length of 30 metres
- (3) Consecutive runs of samples (up to 30 metres) lower than the cutoff may be included in the reported intervals as internal dilution



COMPETENT PERSON'S STATEMENT - TUJUH BUKIT COPPER PROJECT

Exploration Results and Targets

The information in this report which relates to Exploration Activities and Exploration Results is based on, and fairly represents, information compiled by Mr Zach Casley, BSc (Hons). Mr Casley is full-time employee of PT Merdeka Copper Gold Tbk.

Mr Casley is listed as a CPI IAGI (#CPI-199), a Member of the Indonesian Geologists Association (ID: 7083B), a Member of a Masyarakat Geologi Ekonomi Indonesia (ID: B-1173), a Fellow of the Australian Institute of Mining and Metallurgy (ID: 112745), and a Member of the Australian Institute of Geoscientists (ID: 1451)

Mr Casley has sufficient experience relevant to the style of mineralisation and type of deposit under consideration and to the activity being undertaken to qualify as a Competent Person as defined in the 2017 Kode KCMI for Reporting of Exploration Results, Mineral Resources and Mineral Reserves, and the 2012 Edition of the "Australasian Code for Reporting of Exploration Results, Mineral Resources and Ore Reserves".

Mr Casley consents to the inclusion in the report of the matters based on this information in the form and context in which it appears.

JORC CODE, 2012 EDITION - TABLE 1 REPORT

Section 1 Sampling Techniques and Data

Criteria	JORC Code explanation	Commentary
Sampling techniques	 Nature and quality of sampling (eg. cut channels, random chips, or specific specialised industry standard measurement tools appropriate to the minerals under investigation, such as down hole gamma sondes, or handheld XRF instruments, etc). These examples should not be taken as limiting the broad meaning of sampling. Include reference to measures taken to ensure sample representivity and the appropriate calibration of any measurement tools or systems used. Aspects of the 	 Half drill core samples are collected at two (2) metre intervals, core sizes sampled are PQ3, HQ3, and NQ3. Core recovery is recorded for every run, average recovery for the intervals included in this report are 95-98%. Where possible all core is orientated and cut along the orientation mark retaining down hole arrows. With the core rotated in the down hole position (i.e. orientation line towards the front of the core tray), the top half of the core is consistently sampled. Industry standard QAQC protocols included the insertion of certified OREAS standards, duplicates, and blanks. Samples are submitted to the lab for analysis in batches of 40 samples comprising; 35 x 2 metres composite core samples, 2 x standards (6%), 2 x coarse (2 millimetres) duplicates (6%), and 1 x
	determination of	coarse blank. External checks and blind



Prilling tochniques	mineralisation that are Material to the Public Report. In cases where 'industry standard' work has been done this would be relatively simple (eg. 'reverse circulation drilling was used to obtain 1 meter samples from which 3 kilograms was pulverised to produce a 30 grams charge for fire assay'). In other cases more explanation may be required, such as where there is coarse gold that has inherent sampling problems. Unusual commodities or mineralisation types (eg. submarine nodules) may warrant disclosure of detailed information.	resubmissions to an umpire laboratory are at a rate of 1 in 20 (5%), using an additional split at the pulp stage. The same pulps are used for external checks and blind resubmissions, which are submitted with anonymously packaged certified standards. • Analysis of QAQC results suggest sample assays are accurate. • Core samples are weighed, then dried at 60°C, weighed, then the entire sample is crushed to P95% -2 millimetres in a Boyd Crusher with rotary splitter. A 1.5 kilograms split of this material is then pulverised to P95% -200#. • Core samples are processed at Intertek's onsite sample preparation facility, approximately 200 grams pulverised material from each sample is transported direct from site to Intertek Jakarta for analyses. • All exploration drill samples are analysed for gold using 30 grams fire assay, ICP 4-acid digestion with AAS finish, total sulphur (LECCO), sulphide sulphur, mercury by cold vapor method, and sequential copper analysis testing for acid and cyanide soluble copper. • Standard multi-element analyses are used with ICP OES that includes silver and common pathfinder minerals in epithermal and porphyry systems. • No adjustments or calibrations were made to any assay data used in reporting.
• Drilling techniques	Drill type (eg. core, reverse circulation, open-hole hammer, rotary air blast, auger, Bangka, sonic, etc) and details (eg. core diametre, triple or standard tube, depth of diamond tails, face-sampling bit or other type, whether core is oriented and if so, by what method, etc).	 Diamond drilling method triple tube at sizes PQ3, HQ3, and NQ3. Where possible all core is orientated every run using a Reflex orientation tool. Down hole surveys are conducted with a Reflex camera every 25-30 metres down hole. All down hole tools are checked weekly.
Drill sample recovery	Method of recording and assessing core and chip sample recoveries and results assessed. Measures taken to maximise sample recovery and ensure representative nature of the samples. Whether a relationship	 Measurements of core loss and recovery are made at the drill rig, and entered into Geobank Database. Core is marked up relative to core blocks making allowance for any sections of lost core. In some instances, short lengths of core are lost, generally around 5-10 centimetres at the end of a run. This loss occurs mostly in the clay dominant ore

exists between sample

and waste domains. Drill runs are reduced



	recovery and grade and whether sample bias may have occurred due to preferential loss/gain of fine/coarse material.	 to 1.5 metres or less in these areas to maximise core recovery. A null grade is assigned to core loss intervals. All core loss is clearly identified in the core trays by inserting a length of yellow plastic matching the area of core loss, and marked as "core loss". No grade is assigned to intervals of core loss in the database.
Logging	Whether core and chip samples have been geologically and geotechnically logged to a level of detail to support appropriate Mineral Resource estimation, mining studies and metallurgical studies. Whether logging is qualitative or quantitative in nature. Core (or costean, channel, etc) photography. The total length and percentage of the relevant intersections logged.	 All drill core is geologically, geotechnically, and structurally logged. Logging fields include (but is not limited to) lithology, alteration, mineralisation, structure, RQD, RMR, and defect angles. Standard nomenclature is used for logging and codes or abbreviations are input directly into computerised logging sheets. BSI uses Geobank Mobile by Micromine as the front-end data entry platform to the SQL backend. The majority of geological and geotechnical logging is qualitative in nature except measured fields for structure (α and β), RQD and fracture frequency. All core is measured with an Equotip at 7.5 centimetre intervals, which are averaged and reported at 1 meter intervals. Point Load Testing is conducted every 25 metres on all holes. All core is scanned on site using CoreScan. Mineralogy is logged qualitatively. The length of core from holes being reported from the geotech and resource definition drilling is 5,669.1 metres, including surface and underground drilling. 100% of core was logged. There is no selective sampling, all core is logged and assayed. All drill core is photographed and scanned by CoreScan before cutting and sampling. Logging is of a suitable standard to allow for detailed geological and resource modelling.
Sub-sampling techniques and sample preparation	If core, whether cut or sawn and whether quarter, half or all core taken. For all sample types, the nature, quality and appropriateness of the sample preparation technique.	 Core is cut with a saw and half core composites were collected at two (2) intervals. Half core samples were methodically marked up, labelled, cut and prepared at the company's core processing facility on site under geological supervision. Two (2) metre compositing is appropriate for the



- Quality control procedures adopted for all subsampling stages to maximise representivity of samples.
- Measures taken to ensure that the sampling is representative of the in situ material collected, including for instance results for field duplicate/second-half sampling.
- Whether sample sizes are appropriate to the grain size of the material being sampled.

- broad style of porphyry-type related mineralisation.
- The entire half core 2 metres sample is crushed to -6 millimetres in a terminator crusher, then crushed to -2 millimetres in a Smart Boyd crusher with rotary splitter. The first sub sampling is via the Boyd Rotary Splitter, which is set to provide a 1.5 kilograms sub sample for pulverisation to -75 microns in 2 x Labtechnics LM2 pulverisers. 200 grams of material is representatively scooped after the LM2 bowl is emptied onto a rolling sampling mat. This material is sent to ITS Jakarta for analysis.
- Duplicate assaying is carried at a frequency of 6%, with 2 millimetres coarse reject duplicate spits. Heterogeneity analysis shows a high level of repeatability.
- Mineralogical analyses including MLA (mineral liberation analyses) shows gold grains to be 10s of microns in size. Disseminated copper mineralisation shows a range from very fine to coarse grain size. Sample size (2 metres half core) and partial sample preparation protocols are considered appropriate for this style of mineralisation.

Quality of assay data and laboratory tests

- The nature, quality and appropriateness of the assaying and laboratory procedures used and whether the technique is considered partial or total.
- For geophysical tools, spectrometres, handheld XRF instruments, etc, the parametres used in determining the analysis including instrument make and model, reading times, calibrations factors applied and their derivation, etc.
- Nature of quality control procedures adopted (eg standards, blanks, duplicates, external laboratory checks) and whether acceptable levels of accuracy (ie lack of bias) and precision have been established.

- The bulk nature of the sample size (2 metres) and partial preparation procedures (total crush to P95 -2 millimetres, 1.5 kilograms split pulverized to P95 -200#) is considered appropriate for this style of mineralisation. Four acid total dissolution is used for assaying.
- SWIR data is collected on some of the core and assay pulps. The TerraSpec device used is serviced and calibrated yearly at an accredited facility in Australia and routine calibration is done when samples are being analyzed. Hyperspectral logging is carried out on site by CoreScan, calibrations are carried out before every core tray is analysed.
- Industry standard QAQC protocols included the insertion of certified OREAS standards, duplicates, and blanks. Samples are submitted to the lab for analysis in batches of 40 samples comprising: 35 x 2 metres composite core samples; 2 x standards (6%); 2 x course reject duplicates (6%); and 1 x coarse blank. External checks and blind resubmissions to an umpire laboratory are at a rate of 1 in 20 (5%).



		Analyses of laboratory replicate assays
		and duplicate assays show a high degree of correlation. Analyses of Standards show all assay batches to be within acceptable tolerances.
Verification of sampling and assaying	 The verification of significant intersections by either independent or alternative company personnel. The use of twinned holes. Documentation of primary data, data entry procedures, data verification, data storage (physical and electronic) protocols. Discuss any adjustment to assay data. 	 Significant intersections have been verified by alternative senior company personnel. The drill holes being reported are exploration in nature and have not been twinned. Primary assay data is received from the laboratory in soft-copy digital format and hard-copy final certificates. Digital data is stored on a secure SQL server on site with a back-up copy off site. Hard-copy certificates are stored on site in a secure room. There is no adjustment to assay data (for example, no averaging Au analysis).
Location of data points	 Accuracy and quality of surveys used to locate drill holes (collar and downhole surveys), trenches, mine workings and other locations used in Mineral Resource estimation. Specification of the grid system used. Quality and adequacy of topographic control. 	 Drill hole collars are surveyed by total station. The Grid System used is WGS84 UTM 50 South. The topographic surface is surveyed by LIDAR and supplemented by Total Station and DGPS surveys.
Data spacing and distribution	 Data spacing for reporting of Exploration Results. Whether sample compositing has been applied. 	 Drill hole spacing ranges from 300m to 80m in more densely drilling areas. Results reported have been composited, composite grades are weighted average grades with no top cuts applied.
Orientation of data in relation to geological structure	 Whether the orientation of sampling achieves unbiased sampling of possible structures and the extent to which this is known, considering the deposit type. If the relationship between the drilling orientation and the orientation of key mineralised structures is considered to have introduced a sampling bias, this should be assessed and reported if material. 	 Sampled drill holes were designed in 3D to intersect mineralisation at a range of orientations to assess and accommodate potential orientation of mineralisation and structures, while maintaining appropriate spacing between holes. The orientation of samples relative to structural controls is not considered to introduce a sampling bias.
Sample security	 The measures taken to ensure sample security. 	 All core samples are bagged separately into calico bags then dispatched immediately to the on-site sample preparation facility operated by Intertek.



		The core shed has 24-hour security guards, and is fully covered by CCTV. The ITS preparation facility has separate swipe card access to maintain clear chain of custody. After sample preparation, 200 gm aliquots are securely packed and couriered via air freight to ITS Jakarta for analysis.
Audits or reviews	The results of any audits or reviews of sampling techniques and data.	 Dr Francois-Bongarçon (Agoratek International) is engaged to conduct regular reviews and audits of sampling, QAQC, site and external laboratories, and plant samplers, as well as training and improvement initiatives. He has provided input into the design of the prep facility and sample size. His most recent site visit was in November 2019. AMC were engaged to oversee the entire process from drill design, executing the drilling, data collection at the rig and core shed, sample preparation, analysis, and QAQC. AMC have made a number of recommendations to align with best practice and these recommendations have been incorporated, and indicate that the site processes is best practice. AMC have visited the site approximately every six months to confirm the procedures are being followed. The last AMC visit was March 2020.



Section 2 Reporting of Exploration Results

Criteria	JORC Code explanation	Commentary
Mineral tenement and land tenure status	 Type, reference name/number, location and ownership including agreements or material issues with third parties such as joint ventures partnerships, overriding royalties, native title interests, historical sites wilderness or national park and environmental settings. The security of the tenure held at the time of reporting along with any known impediments to obtaining a licence to operate in the area. 	subsidiary, PT BSI, owns the Mining Business License (IUP) for Operation and Production for the Tujuh Bukit Project and covers an area of 4,998 hectares. The IUP for Operation and Production is valid for an initial 20 (twenty) years and is extend-able by way of 2 (two) distinct 10 (ten) year options. • A wholly owned subsidiary of PT BSI, PT Damai Suksesindo, holds an adjoining IUP Exploration covering an area of 6,558.46 hectares.
Exploration done by other parties	 Acknowledgment and appraisal of exploration by other parties. 	, , ,
Geology	Deposit type, geological setting and style of mineralisation.	Tujuh Bukit is classified as a high-level



Criteria	JORC Code explanation	Commentary
		 enhanced and overprinted by telescoped high-sulphidation epithermal copper-gold mineralisation. The high-sulphidation mineralisation has been strongly oxidized near-surface.
Drill hole Information	 A summary of all information material to the understanding of the exploration results including a tabulation of the following information for all Material drill holes. 	Refer to above figures & tables.
Data aggregation methods	 In reporting Exploration Results, weighting averaging techniques, maximum and/or minimum grade truncations (eg cutting of high grades) and cut-off grades are usually Material and should be stated. Where aggregate intercepts incorporate short lengths of high grade results and longer lengths of low grade results, the procedure used for such aggregation should be stated and some typical examples of such aggregations should be shown in detail. The assumptions used for any reporting of metal equivalent values should be clearly stated. 	composited interval with no top or bottom cut applied. To delineate the extents of the broader intercepts reported a nominal grade boundary of 0.2 % Cu and or 0.2 parts per million Au was used. • Shorter high-grade aggregate intercepts are selected where a clear grade break is visible in the data; these breaks can coincide with interpreted domain boundaries where domains are identified by having different alteration styles. • Metal equivalent values are not used.
Relationship between mineralisation widths and	 These relationships are particularly important in the reporting of Exploration Results. If the geometry of the mineralisation 	 Holes reported are drilled at various angles to assess and accommodate mineralised geometry. Some holes



Criteria	JORC Code explanation	Commentary
intercept lengths	respect to the drill hole angle is known, its nature should be reported.	·
Diagrams	 Appropriate maps and sections (with scales) and tabulations of intercepts should be included for any significant discovery being reported These should include, but not be limited to a plan view of drill hole collar locations and appropriate sectional views. 	
Balanced reporting	 Where comprehensive reporting of all Exploration Results is not practicable, representative reporting of both low and high grades and/or widths should be practiced to avoid misleading reporting of Exploration Results. 	
Other substantive exploration data	 Other exploration data, if meaningful and material, should be reported including (but not limited to): geological observations; geophysical survey results; geochemical survey results; bulk samples – size and method of treatment; metallurgical test results; bulk density, groundwater, geotechnical and rock characteristics; potential deleterious or contaminating substances. 	were reported to the ASX in 2008 - 2012 by Intrepid Mines Ltd.
Further work	 The nature and scale of planned further work (eg tests for lateral extensions or depth extensions or large-scale step-out drilling). 	results will take place in 2020 with up to 50,000 metres of additional drilling from the exploration decline.



Criteria	JORC Code explanation	Commentary
	 Diagrams clearly highlighting the areas of possible extensions, including the main geological interpretations and future drilling areas, provided this information is not commercially sensitive. 	



For further information please contact:

Mr. Simon Milroy (Vice President Director)
PT Merdeka Copper Gold Tbk
The Convergence Indonesia 20th Floor
Jl. H.R. Rasuna Said, Karet Kuningan, Setiabudi
Jakarta 12940 - Indonesia

T: +62 21 2988 0393

E: investor.relations@merdekacoppergold.com

About PT Merdeka Copper Gold Tbk.

PT Merdeka Copper Gold Tbk ("Merdeka"), a holding company with operating subsidiaries engaging in mining business activities, encompassing: (i) exploration; (ii) production of gold, silver, copper (and other related minerals); and (iii) mining services.

The company's current major assets are the: (i) Tujuh Bukit Copper Project; (ii) Pani Joint Venture; (iii) Wetar / Morowali Acid Iron Metal Project; (iv) Tujuh Bukit Gold Mine and; (v) Wetar Copper Mine.

The Tujuh Bukit Copper Project deposit is one of the world's top ranked undeveloped copper and gold mineral resources, containing approximately 8.7 million tonnes of copper and 28 million ounces of gold.

As a world-class Indonesian mining company, Merdeka is owned by prominent Indonesian shareholders including: PT Saratoga Investama Sedaya Tbk., PT Provident Capital Indonesia and Mr. Garibaldi Thohir. Merdeka's three major shareholders have exceptional track records in successfully identifying, building and operating multiple publicly listed companies in Indonesia.

Refer to the Annual Statements of Mineral Resources and Ore Reserves on www.merdekacoppergold.com